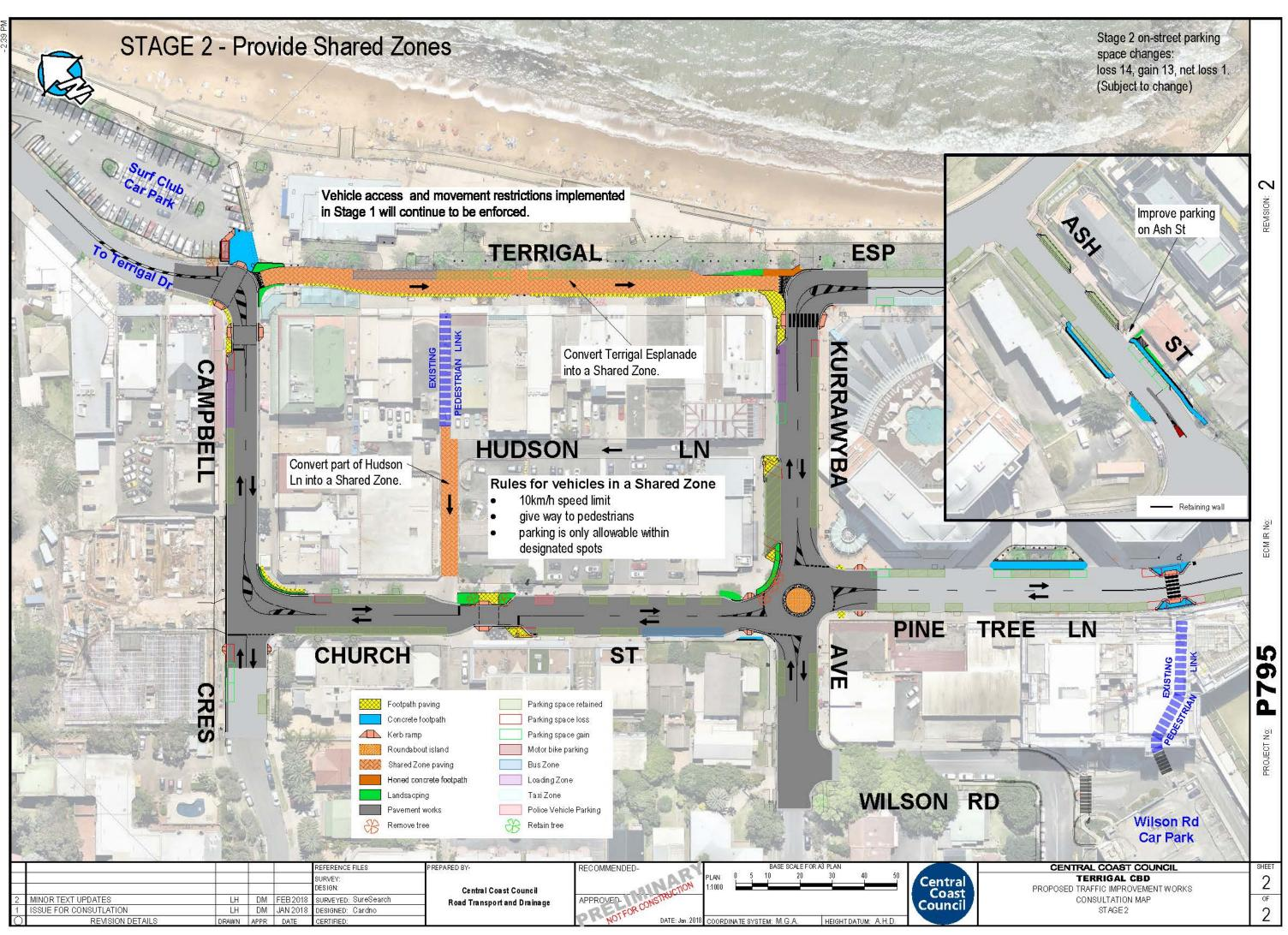
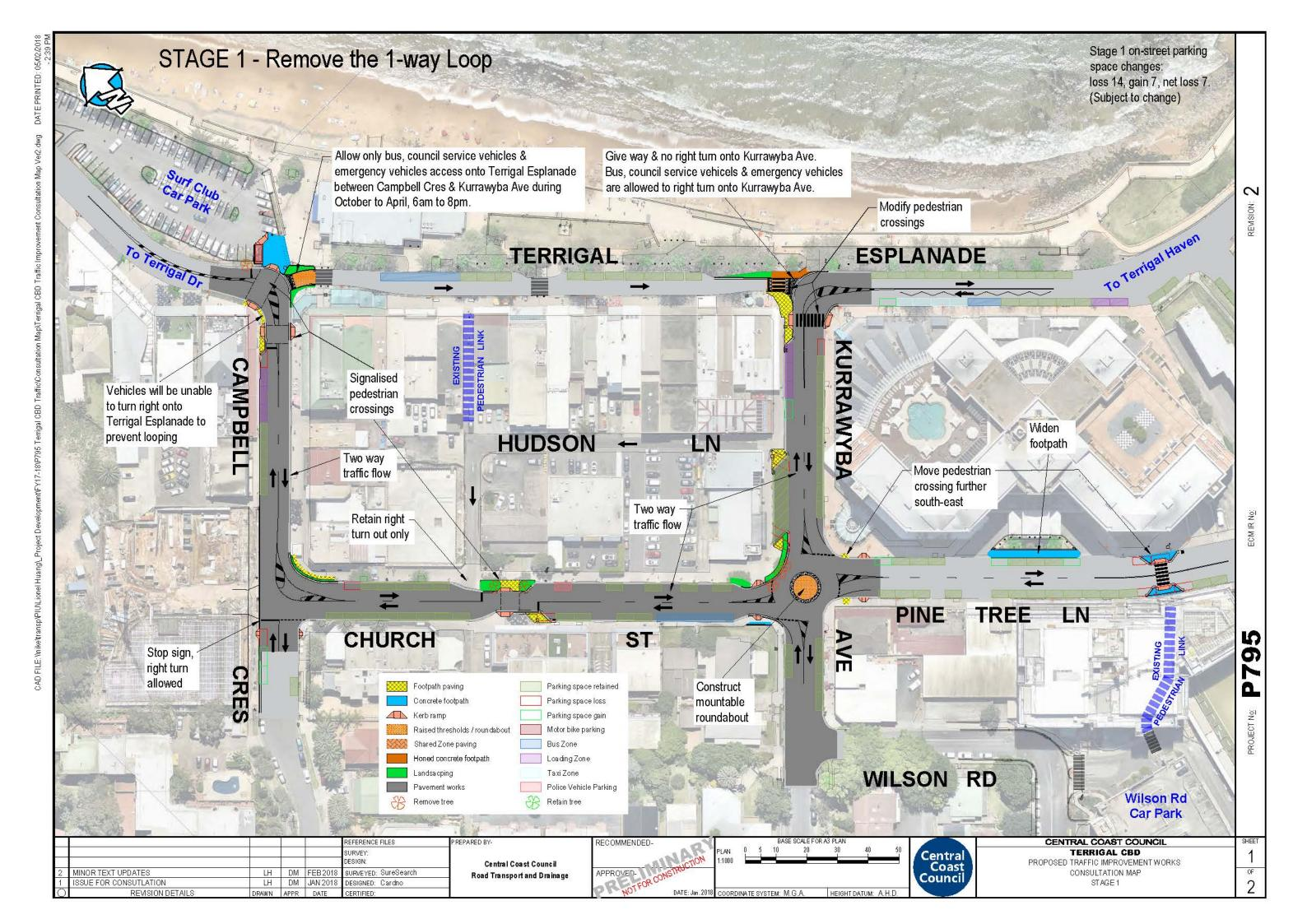
# Appendices

## **Appendix A**

Original concept design for Stage 1 and 2 – Displayed for community feedback in February 2018





## **Appendix B**

Media release

2 February 2018

# Let's talk Terrigal - Council announces improvements for key tourism hub

Central Coast Council will shortly commence consultation with the community on a series of projects in and around the Terrigal commercial precinct.

Mayor Jane Smith said as Terrigal continues to grow as a popular destination for visitors and Central Coast residents alike, Council is working to enhance the amenity of the area through the delivery of major infrastructure and urban design projects.

"Throughout February, Council will be providing information to the community and seeking feedback on key projects including changes to traffic flow through the Terrigal CBD and the installation of smart parking sensors to improve parking in the area," Mayor Jane Smith said.

"Once completed, these projects will improve traffic flow and parking as well as deliver improvements to the general amenity of the area for tourists and residents alike.

"I encourage the community to come along to one of our *Let's Talk Terrigal* information sessions later this month."

The works planned for Terrigal CBD valued at \$2,209,000 have been funded through the NSW State Government's Stronger Communities Fund made available to all newly merged Councils.

The installation of smart parking sensors, including the development of a smartphone App that the community can use to find their closest available parking space, has been made possible through a grant of \$114,000 from the Australian Government's Smart Cities and Suburbs Program.

Council is also investigating further opportunities to improve parking in Terrigal as part of a regionwide parking strategy and will be seeking community input as this is developed.

Information sessions will be held on Monday 26 February and Wednesday 28 February from 6.30pm – 8.30pm at Terrigal Surf Club.

Detail about the plans and projects planned for Terrigal can be found at <u>www.yourvoiceourcoast.com</u>

Community feedback is open until 2 March, 2018.

#### Media Contact: Alison Ayres (02) 4304 7595 or 0408 967 236

View all Central Coast Council's recent media releases on our website.

To keep up to date with Council's breaking news like/follow our <u>Facebook</u> and <u>Twitter</u> pages

## **Appendix C**

#### Advertising and publications

#### Coast Connect Story 15 February 2018

## Let's talk Terrigal

Over the coming years, Council is planning to deliver some exciting improvements in and around the Terrigal commercial precinct to enhance the amenity of the area, which continues to be a key tourism hub for the Central Coast.

These improvements include changes to traffic flow through the Terrigal CBD and the installation of smart parking sensors to improve parking in the area.


The works planned for Terrigal CBD are valued at \$2,209,000 and will be funded through the NSW State Government's Stronger Communities Fund made available to all newly merged Councils. This project was endorsed by the community as a priority project in late 2016 when Council asked the community how they would like us to spend Stronger Communities Funding. Council is consulting with the community on this project prior to construction, scheduled for May of this year.

The installation of smart parking sensors, including the development of a smartphone App designed to assist with finding available parking spaces, has been made possible through a grant of \$114,000 from the Australian Government's Smart Cities and Suburbs Program. Council will be informing the community of the planned placement of these sensors due to be rolled out later this year.

Council is also investigating further opportunities to improve parking in Terrigal as part of a region-wide parking strategy and will invite community input as this is developed.

Find out more about these and other Terrigal based projects and provide feedback on the proposed Terrigal traffic flow improvements by coming along to Information Sessions on Monday 26 February and Wednesday 28 February from 6.30pm – 8.30pm at Terrigal Surf Life Saving Club.

To view the plans and projects planned for Terrigal and register for an Information Session, go to **yourvoiceourcoast.com** Community feedback is open until 2 March, 2018.



#### Coast Connect Advertisement 22 February 2018



#### Let's Talk Terrigal

Over the coming years, exciting improvements are planned for Terrigal that will enhance the amenity of the area through the delivery of a number of infrastructure and urban design projects.

The first of these include:

- CBD Traffic flow improvements
- Smart parking sensor installation

To find out more about these projects and provide your feedback on the proposed CBD Traffic flow improvements, come along to an information session:

Monday 26 FebruaryWednesday 28 February6.30pm to 8.30pm6.30pm to 8.30pmTerrigal Surf Life Saving ClubTerrigal Surf Life Saving Club

Find out more and RSVP for a session at **yourvoiceourcoast.com.** Your feedback is invited until <mark>Friday 2 March 2018.</mark>

## **Appendix D**

#### Tweets (various dates)

#### CentralCoastCouncil @CCoastCouncil Feb 26

Let's talk Terrigal - Information sessions on the proposed changes to Terrigal CBD traffic flow and installation of smart parking sensors are on tonight and Wed 28 Feb at Terrigal Surf Club from 6.30pm. To register for a session or find out more, go to ow.ly/Fmrp30igQzQ



#### Hide Media

4



2

**T**3

#### CentralCoastCouncil @CCoastCouncil Mar 1

1

[÷] v

1

Let's talk Terrigal consultation extended! Consultation on proposed changes to Terrigal CBD traffic flow has been extended to Friday 9 March. If you haven't had your say on the plans, jump onto ow.ly/8krl30igR5c to view the details and lodge your submission.



#### Hide Media

♠ Z ▼ ♥1 E ▼ E



#### CentralCoastCouncil @CCoastCouncil Feb 12

Let's talk Terrigal! What do you think about proposed changes to Terrigal CBD traffic flow? Do you want to learn more about smart parking sensors coming to Terrigal. Register today for information sessions on 26 and 28 Feb at 6.30pm at Terrigal SLSC. ow.ly/v6OJ30igQog



#### Hide Media

#### GentralCoastCouncil @CCoastCouncil Feb 28

Let's talk Terrigal! Have your say on the proposed changes to Terrigal CBD traffic flow and learn more about smart parking sensors coming to the area at our final information session tonight at Terrigal SLSC at 6.30pm. Registration and more information at ow.ly/KDBX30igQQv



#### Hide Media

4

🔁 🔻 🖤 2 🗄 💌 🚦



Let's talk Terrigal! Consultation on proposed traffic flow changes closes Friday 9 March. To have your say on this Stronger Communities Funded project and learn more about smart parking sensors, parking strategies and other Terrigal projects, jump onto ow.ly/ZSdO30iEXb0.



Hide Media



#### Facebook post 12 February 2018



· 12 February · @

Let's talk Terrigal! As this area continues to grow as a popular destination for locals and tourists alike, we are working to enhance its amenity through the delivery of a number of infrastructure and urban design projects.

The first of these projects involve changes to traffic flow through the Terrigal CBD and the installation of smart parking sensors.

To get involved, come along to an information session at Terrigal Surf Life Saving Club on Monday 26 or Wednesday 28 Februa... See more



#### Facebook post 22 February 2018



· 22 February · @

...

....

Let's talk Terrigal! Council will shortly commence a number of projects in the Terrigal area and we want to talk to the community about these before we kick off.

Projects include changes to improve traffic flow through the Terrigal CBD and the installation of smart parking sensors. These projects have been made possible through State and Federal Government Funding.

To find out more come along to our Information Sessions on Monday 26 and Wednesday 28 February from 6.30pm at Terrigal Surf Life Saving Club. To register for these sessions, learn more these projects or provide feedback on traffic flow changes, go to www.yourvoiceourcoast.com



### Facebook post 1 March 2018



1 March at 14:20 · 🥥

...

Let's talk Terrigal! Consultation with the community on the proposed changes to Terrigal CBD traffic flow has been extended to Friday 9 March. If you haven't had your say on the plans, jump onto

www.yourvoiceourcoast.com to view the details and lodge your submission.

You can also view other projects including installation of smart parking sensors, the development of a parking strategy for Terrigal, Terrigal Rock Pool restoration and Banjo's Skate Park and Rotary Park playground upgrade.



## **Appendix E**

Brochure and distribution area



# Let's talk Terrigal

FEBRUARY 2018

### Over the next few years exciting improvements are planned for Terrigal with some kicking off in the next few months.

As Terrigal continues to grow as a popular destination for locals and visitors alike, Council is working to enhance the amenity of the area through the delivery of a number of infrastructure and urban design projects.

There is currently one project open for community comment, and a few more we'd like to tell you about.

You can find out more inside this brochure, by visiting yourvoiceourcoast.com or attending an information session.

## Find out more

**Information sessions** Monday 26 February, 6.30pm to 8.30pm Terrigal Surf Life Saving Club

Wednesday 28 February, 6.30pm to 8.30pm Terrigal Surf Life Saving Club

View more information and FAQs at **yourvoiceourcoast.com** 

Send a submission for traffic flow improvements by Friday 2 March via

- yourvoiceourcoast.com
- ask@centralcoast.nsw.gov.au
- P.O. Box 20, Wyong NSW 2259

# **CBD traffic flow improvements**

## **Open for consultation**

Community feedback is being sought on proposed changes to traffic flow and pedestrian access in the Terrigal CBD. A design has been developed using feedback received from the community as part of a study conducted in 2016. The proposed changes will be delivered in two stages.

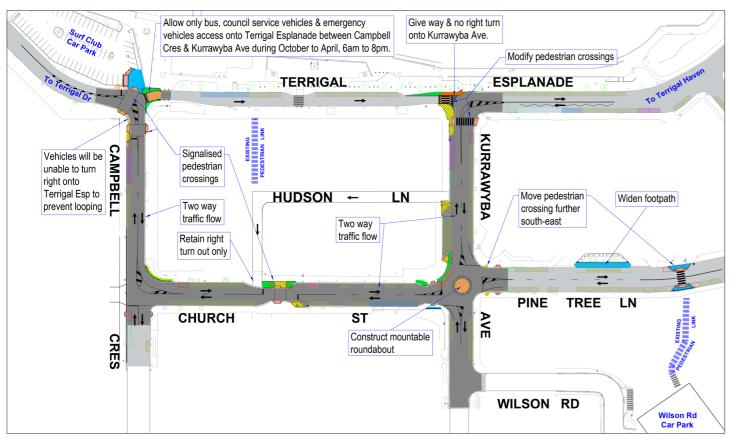
Feedback on the designs is open until Friday 2 March.

## Stage 1

This stage involves the conversion of Campbell Crescent, Church Street and Kurrawyba Avenue to two-way traffic, installing signalised pedestrian crossings to better manage unrestricted pedestrian movements, road and footpath adjustments and introducing vehicle access restrictions along Terrigal Esplanade during peak times. Buses and emergency vehicles will be allowed access at all times.

### Restricting vehicle access along Terrigal Esplanade during peak times will create a safer and more accessible area for pedestrians. The proposed restricted times would be in place between October to April from 6am to 8pm all days.

Stage 1 has been enabled by the NSW State Government's Stronger Communities Funding made available to newly merged Councils. Council will consider community feedback to finalise the design. Construction is scheduled to commence in May 2018.



## **Terrigal parking update**

This year council will be installing approximately 270 smart parking sensors in Terrigal to help residents and visitors find parking spots faster and improve parking turn over in the CBD. The sensors will be installed at the Terrigal Surf Club car park and The Haven.

Drivers will also be able to download a free parking app to check parking availability before heading to Terrigal. This same app can also be used once the sensor system is installed in the Gosford CBD.

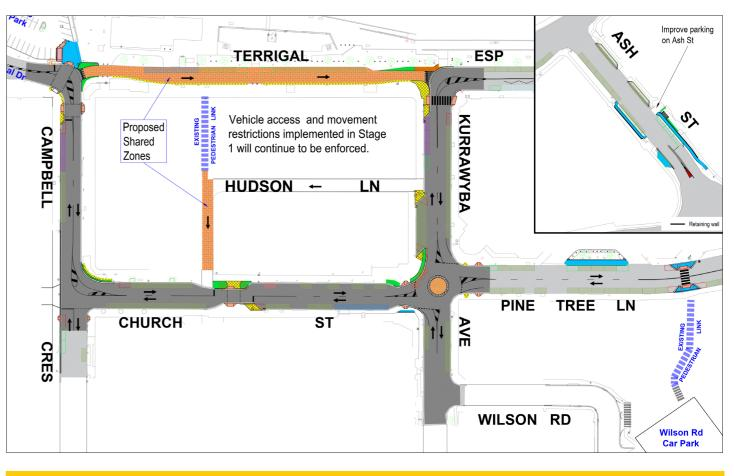
This is scheduled to be completed in 2019.

## Stage 2

Stage 2 involves raising and paving Terrigal Esplanade and a part of Hudson Lane to create a Shared Zone with a 10km/h speed limit.

This zone will significantly improve the public amenity and allow unimpeded pedestrian access between the beach and the shops. Stage 2 will also involve improving on-street parking spaces on Ash Street.

Council will display a refined design for Stage 2 later this year however funding for Stage 2 has not been allocated.



### Go to yourvoiceourcoast.com to:

- View the more detailed designs for Stage 1 & 2
- Read the FAQs •
- View the Stage 1 construction timetable •
- Make a submission for this project

This information is also available to view at Erina Library.

For more information, contact project manager David Medcalf on 4325 8237 or email david.medcalf@centralcoast.nsw.gov.au

In addition to the introduction of parking sensors and traffic flow improvements, Council is currently investigating further opportunities to improve parking in Terrigal as part of a region-wide parking strategy. The community will have an opportunity to provide input into this strategy as it is developed.

For more information, get in touch with our project managers: ntral Coast parking strategy nie Barclay one: 4350 5534 nail: jamie.barclay@centralcoast.nsw.gov.au

| Smart parking sensors                        | Ce  |
|--|-----|
| Warren Murphy                                | Jan |
| Phone: 4325 8165                             | Pho |
| Email: warren.murphy@centralcoast.nsw.gov.au | Em  |
|  |     |

# Banjo's Skate Park and Rotary Park playground upgrade

Award-winning skate park and youth space designers, Convic, who designed and constructed Bato Yard Skate Park in Bateau Bay, have been awarded the tender to design and construct Banjo's Skate Park in the south east corner of Terrigal Lagoon Reserve.

Due for completion mid this year, the new skate park will cater for local families and incorporate elements for both beginner and intermediate riders.

Until that time, the community can enjoy the new play equipment, park furniture and BBQ facilities at nearby Terrigal Rotary Park which continues to grow in popularity since opening in December 2017.



## **Terrigal rock pool**

The NSW Government has provided \$250,000 from the Public Reserves Management Fund Program to assist with works at Terrigal Rock Pool.

Council is currently investigating restoration options and will seek community feedback on the proposed repairs this year.



Photo: Douglas Partners

## Did you know?

You can easily get information on road, drainage, water and sewer projects happening in Terrigal and across the coast on Council's website?

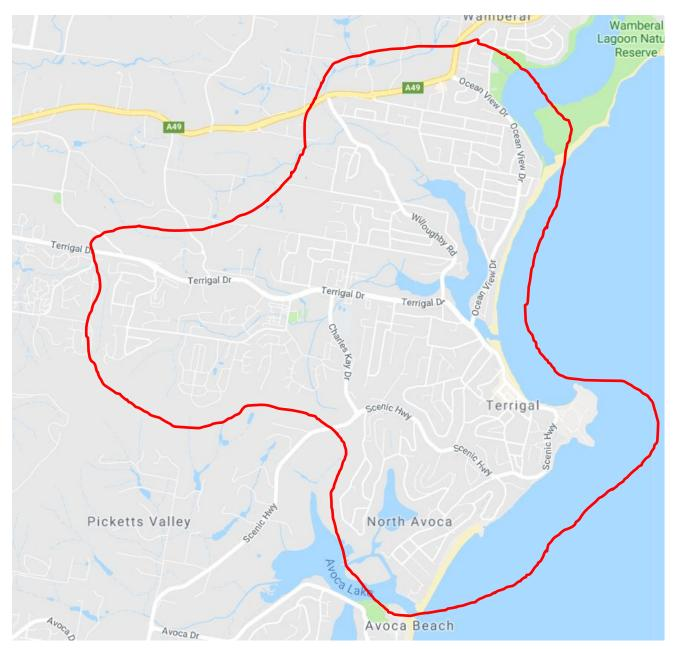
Go to centralcoast.nsw.gov.au/majorprojects to view the interactive maps and download suburb-by-suburb lists of roads and drainage projects.

**Phone:** 02 4350 5555 (Wyong) (02) 4325 8222 (Gosford) **Post:** P.O. Box 20, WYONG NSW 2259 **Email:** ask@centralcoast.nsw.gov.au

**FEBRUARY 2018** 



### Distribution area



## **Appendix F**

Poster



# Let's talk Terrigal

### Over the next few years exciting improvements are planned for Terrigal with some kicking off in the next few months.

As Terrigal continues to grow as a popular destination for locals and visitors alike, Council is working to enhance the amenity of the area through the delivery of a number of infrastructure and urban design projects.

The community are invited to comment on proposed CBD traffic flow improvements and learn more about other projects, including the installation of smart parking sensors.

### Find out more at an information session:

Monday 26 February 6.30pm to 8.30pm Terrigal Surf Life Saving Club Wednesday 28 February 6.30pm to 8.30pm Terrigal Surf Life Saving Club

ask@centralcoast.nsw.gov.au

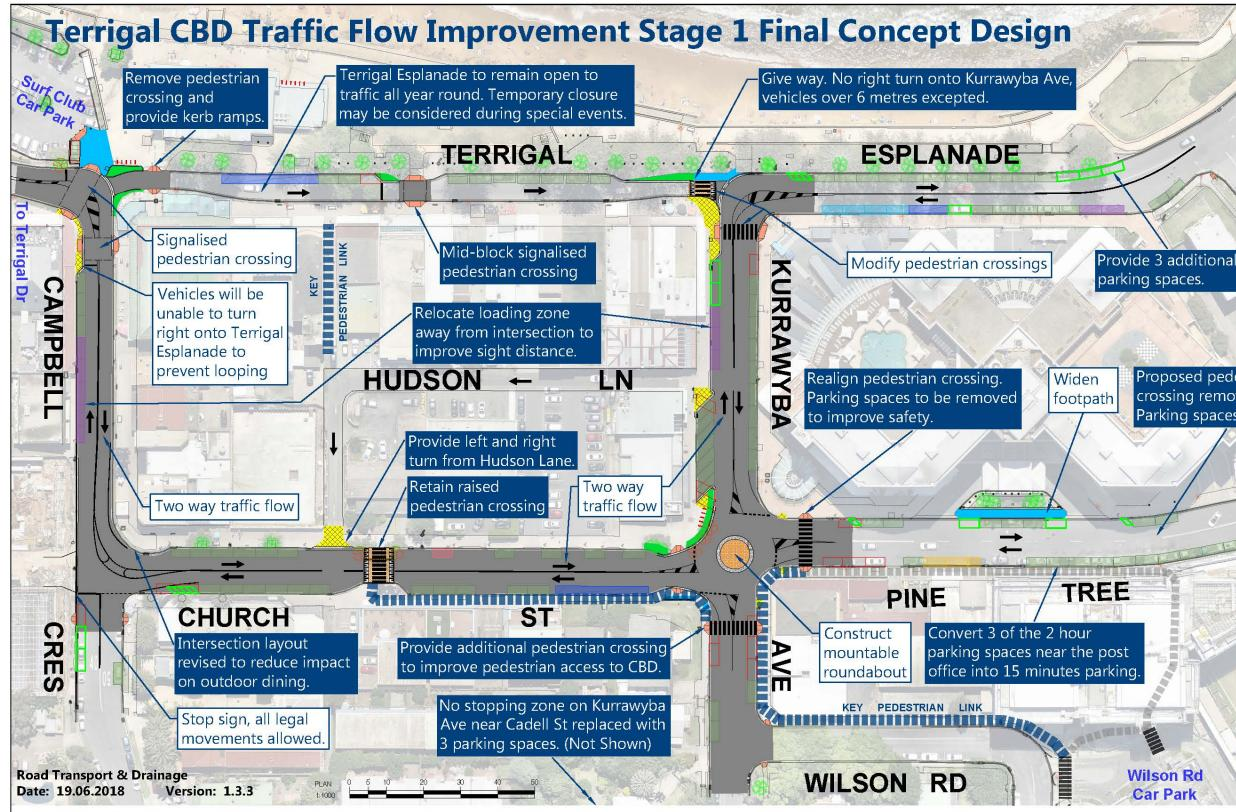
# Find out more and RSVP for a session at **yourvoiceourcoast.com**

Feedback on CBD traffic flow improvements closes on Friday 2 March 2018

Ph: 02 4350 5555 (Wyong) (02) 4325 8222 (Gosford) P.O. Box 20, WYONG NSW 2259

## **Appendix G**

Final concept design for Stage 1– June 2018



## **Key Design Changes Since the Consultation Period**

- 1. To maximise on-street parking in the CBD, Terrigal Esplanade will remain open to traffic all year round. The existing raised pedestrian crossing on Terrigal Esplanade near Campbell Crescent will be removed to give priority to vehicles entering Terrigal Esplanade and improve traffic flow. A signalised pedestrian crossing will be provided on Terrigal Esplanade mid-way between Campbell Crescent and Kurrawyba Avenue to improve pedestrian safety and regulate traffic flow. The provision of pedestrian control signals is subject to RMS approval.
- The pedestrian crossing in Church Street will be retained and funds reallocated to 2. provide the signalised pedestrian crossing mid-way on Terrigal Esplanade.
- 3. The existing pedestrian crossing on Pine Tree Lane will be reinstated close to the

intersection with Kurrawyba Avenue to provide better pedestrian access to the CBD. Four parking spaces will be removed to ensure safe use of this crossing. The proposed pedestrian crossing further along Pine Tree Lane has been removed and the five associated parking spaces have been reinstated.

- 4. An additional pedestrian crossing will be provided on Kurrawyba Avenue near Church St to provde better pedestrian access to the northern part of the CBD.
- 5. Additional on-street car parking and motor bike parking spaces will be provided in various locations in the CBD to minimise impact on parking. This will result in a net loss of four car parking, and a net gain of nine motor bike parking spaces in the CBD and fringe areas. The proposed changes to on-street parking are subject to Local Traffic Committee approval.

Proposed pedestrian crossing removed. Parking spaces reinstated.

LN

ToTerrigatHaven

PSH

## Central Coast Council

# Wilson Rd

# Key

Existing Design

Design Changes

| The company of the | and a second |
|--------------------|--|
|                    | Footpath paving  |
|                    | Concrete footpath  |
|                    | Kerb ramp  |
|                    | Raised thresholds / roundabout   |
|                    | Landscaping  |
|                    | Pavement works   |
|                    | Car parking space retained   |
|                    | Car parking space loss   |
|                    | Car parking space gain   |
|                    | Motor bike parking space gain  |
|                    | Motor bike parking space retained  |
|                    | Bike racks   |
|                    | Bus Zone   |
|                    | Loading Zone   |
|                    | Taxi Zone  |
|                    | Australian Post Vehicle Parking  |
|                    | Police Vehicle Parking   |
| 33                 | Remove tree  |
| 8                  | Retain tree  |